

BURSA ULUDAĞ ÜNİVERSİTESİ ZİRAAT FAKÜLTESİ DERGİSİ Journal of Agricultural Faculty of Bursa Uludag University e-ISSN 2651-4044 https://dergipark.org.tr/tr/pub/bursauludagziraat http://www.uludag.edu.tr/ziraatdergi Haziran/2022, 36(1), s. 87-102

ARAŞTIRMA MAKALESİ

Geliş Tarihi (Received): 01.10.2021 Kabul Tarihi (Accepted): 18.11.2021 **RESEARCH ARTICLE**

Evaluation of Gebze-Orhangazi-İzmir Highway's Landscape Plants^A

Esra ÖZKAN¹, Murat ZENCİRKIRAN^{2*}

Abstract: In this study, Gebze-Orhangazi-İzmir Highway, which is the longest completed highway in Turkey with a length of 426 km, landscape plants have been examined in terms of ecological, aesthetic and suitability criteria. Gebze-Orhangazi-İzmir Highway consists of 7 sections, namely Gebze-Orhangazi, Orhangazi-Bursa, Bursa-Susurluk, Susurluk-Balıkesir, Balıkesir-Kırkağaç, Kırkağaç-Manisa, and Manisa-İzmir. It has been determined that 107 landscape plant taxa are used in the whole study area. It has been determined that Gebze-Orhangazi section has the highest taxa diversity and Bursa-Susurluk section has the least taxa diversity. It is seen that a total of 6,144,974 plants are used in the whole highway. Of landscape plants which are used as taxa, 59.81% are exotic (foreign), 40.19% are natural (domestic). It has been found that 74.77% of them are resistant to frost, 63.55% of them are resistant to drought, and 37.38% of them are resistant to salinity. It is observed that 92.52% of the taxa are suitable for the highway landscape.

Anahtar Kelimeler: Gebze-Orhangazi-İzmir Highway, Highway landscape, Landscape plants.

^A This study was produced from part of Esra ÖZKAN 's Master Thesis. No ethics commission permission is required in this manuscript. The manuscript has been prepared in accordance with publication and research ethics.

^{*} **Sorumlu yazar/Corresponding Author:** ² Murat ZENCİRKIRAN, Bursa Uludağ Üniversitesi, Ziraat Fakültesi, Peyzaj Mimarlığı Bölümü Bölümü, 16059, Bursa-TÜRKİYE, mzencirkıran@uludag.edu.tr, OrcID 0000-0003-0051-8937

¹ Esra ÖZKAN, Bursa Uludağ Üniversitesi, Ziraat Fakültesi, Peyzaj Mimarlığı Bölümü Bölümü, 16059, Bursa-TÜRKİYE, esraozkann@windowslive.com, OrcID 0000-0003-3325-0391

Attf/Citation: Özkan, E. ve Zencirkıran, M. 2022. Evaluation of Gebze-Orhangazi-İzmir Highway's Landscape Plants. Bursa Uludag Üniv. Ziraat Fak. Derg., 36(1), 87-102. https://doi.org/10.20479/bursauludagziraat.1003397

Gebze-Orhangazi-İzmir Otoyolunun Peyzaj Bitkilerinin Değerlendirilmesi

Öz: Bu çalışmada, 426 km uzunluğu ile Türkiye'nin yapımı tamamlanmış en uzun otoyolu olan Gebze-Orhangazi-İzmir otoyolu peyzaj bitkileri ekolojik, estetik ve uygunluk kriterleri bakımından incelenmiştir. Gebze-Orhangazi-İzmir Otoyolu; Gebze-Orhangazi, Orhangazi-Bursa, Bursa-Susurluk, Susurluk-Balıkesir, Balıkesir-Kırkağaç, Kırkağaç-Manisa ve Manisa-İzmir olmak üzere 7 ayrı kesimden oluşmakta olup çalışma alanının tamamında 107 farklı peyzaj bitki taksonunun kullanıldığı tespit edilmiştir. En yüksek takson çeşitliliğinin Gebze-Orhangazi kesiminde yer aldığı, en az takson çeşitliliğinin ise Bursa-Susurluk kesiminde olduğu belirlenmiş olup otoyol bütününde toplam 6.144.974 adet bitkinin kullanıldığı görülmüştür. Peyzaj bitkisi olarak kullanılan taksonların %59,81'inin egzotik (yabancı yurtlu), %40,19'unun doğal (yerli yurtlu) taksonlardan seçildikleri aynı zamanda taksonların %85,05'inin hava kirliliğine, %76,64'ünün rüzgara, %35,52'sinin dona, %74,77'sinin sıcaklığa %63,55'inin kuraklığa, %37,38'inin ise tuzluluğa karşı dayanıklı oldukları bulunmuştur. Taksonların %92,52'sinin otoyol peyzajı için uygun taksonlar olduğu görülmüştür.

Keywords: Gebze-Orhangazi-İzmir Otoyolu, Otoyol Peyzajı, Peyzaj Bitkileri.

Introduction

Described as "roads with special coating on which entry and exit are banned except specific places and conditions especially allocated for through traffic, where pedestrians, animals and non-motorized vehicles may not enter but from which authorized motor vehicles benefit, that are divided and bi-directional, each of the directions has three or more lanes, and where traffic is subjected to a special control", highways are transportation systems with high standards that allow fast and safe vehicle traffic and were started to be used in our country firstly in 1973 (Balkaya 2016, Dere 2017). Today, the total length of highways in Turkey has reached 3,164 km (Figure 1).



Figure 1. Map of Highways in Turkey (Anonymous 2020)

Landscape works carried out on roads are divided into three groups: 1. The solution of the problems that arise after the restoration of the nature that is deteriorated due to road construction and the opening of the road for use (problems in cutting and embankment slopes and the material receiving places, rockslide and landslide, environmental pollution), 2. Works aimed at ensuring the safety and comfort of road users (prevention of the disturbance caused by headlights on highways with a traffic island, an increase of the visibility distance in undulating lands, identification of bridge, crossroad, settlement and recreation areas, etc.), 3. The protection and maintenance of road landscaping (facility and planted areas) (Köseoğlu 1980). Elements of the plan such as the project speed of the road, road route, parallelism, cuttings and embankments, geometric road standards, and vegetation affect the relations between the roads and the landscape (Koç 1979, Koç and Şahin 1999, Dirik 2005).

In the design of high-standard highways that respond to the increasing traffic density and transportation needs, important solutions are required in terms of aesthetics as well as technical aspects (Balkaya 2016).

The purpose of landscaping carried out on highways; Repairing the natural structure destroyed by the road construction by using natural plants of that region, making improvements on the slopes where surface flows may occur, protecting the nearby settlements where the highway passes from negative effects such as noise, pollution, harmful gases, ensuring that the vehicles slow down without harming the driver in case they go off the road, it is to make the tunnel, toll booth entrances and exits and junction entrances and exits clear, that is, to minimize the negative effects that may occur on the highway and to ensure the safety and security of those travelling on the highway (Selimoğlu 1994, Karakaş 1998, Otuzoğlu et al. 2014).

Newly constructed roads should be built in harmony with nature without disturbing the natural structure of the region throughout their routes (Ertekin 2010) and plantation work should be prepared for roads by taking into account the general climate and environmental conditions (Selim ve Atabey 2020). Plantation works on highways are one of the primary factors that affect the relationship between the road line and the landscape and the plant taxa that are used for architectural, engineering, climatic and aesthetic functions (Türkdoğdu 2016) play a key role for a successful and permanent landscape.

From this point of view, the landscape plants used on "Gebze-Orhangazi-İzmir Highway" which has the longest completed road network in Turkey were evaluated in terms of ecological, aesthetic and suitability criteria for highway landscape tree in this study.

Material and Method

The landscape (design) plants that were used for planting design projects on the route of Gebze-Orhangazi-İzmir Highway (Figure 2), which has the longest road network in Turkey and includes transitions to Kocaeli, Bursa, Balıkesir, Manisa, and İzmir provinces, and still take place within the borders of the highway constitute the main material of this study.



Figure 2. The location of the study area (Original)

The research method consists of three stages, namely data collection, land observation and evaluation of the obtained data.

In the first stage, the resources (thesis, book, report, article, etc.) related to the subject were investigated and collected, landscape projects of the study area and the project reports were obtained after having contacts with the related institutions.

In the second stage, the landscape projects were examined according to the principles of highway landscape planning and implementation (Köseoğlu 1980, Selimoğlu 1994, Karakaş 1998, Türkdoğdu 2016, Metin Öz 2019). The study area was visited and on-site observations were made for compliance of the project with the implementation in the field, then field study performed by taking photos of the study. The taxa used in the highway landscape design were identified with the studies. For the identified taxa, classifications were made in terms of:

- a. Distributions,
- b. Aesthetic characteristics,
- c. Ecological tolerance and requirement status,
- d. Distributions of maintenance needs,
- e. Suitability status for highway planting.

Aesthetic characteristics are evaluated as:

- Form (pyramidal-columnar, round-spherical, spreading, weeping),
- Texture (coarse, medium, and fine),
- Colour of leaves (green, yellow-red, light green, dark green, red-green, green, yellow-green, grey-green, blue-green),

- Colour of flowers (yellow, red, white, pink, greenish yellow, cream-white, cream, pink-white, lilac-purple, different colours),
- Scent and emphasis effect (there is (+), there isn't (-)),
- Fall colour effect (active (+), not active (-)) (Pamay 1992, Pamay 1993, Hillier 1998, Güngör et al. 2002, Zencirkıran 2013, Anonymous 2019a, Anonymous 2019b, Anonymous 2019c).

Of taxa; ecological tolerance status (air pollution-wind-frost-temperature-salinity-drought resistances) (1. not resistant, 2. moderately resistant, 3. resistant), light requirements (1. penumbra, 2. sun/penumbra, 3. sun), Plant maintenance requirements (1. low, 2. medium, 3. high)) and suitability status to be road side tree (suitable (+), unsuitable (-)) were demonstrated by benefitting from researchers such as (Ermeydan et al. 2016, Zencirkıran and Akdeniz 2017, Akdeniz et al. 2017, Akdeniz et al. 2019, Anonymous 2019d).

At the third stage of the study, the obtained data was evaluated and time series analysis in SPSS 22 program was used for the evaluation of the data.

Results

6,144,974 plants in total were used in Gebze-Orhangazi-İzmir Highway landscape that was examined within scope of the study, 1.274.852 of which are trees, 4.739.179 of which are shrubs, 219 of which are palms, 24.585 of which are climbers, 400 of which are herbaceous plants, and 105.739 of which are groundcovers. In the study area, 107 taxa of landscape plants belonging to 75 genera in 49 families were determined (Table 1).

Table 1. The taxa identified	throughout the	whole studv area (Gebze-Orhangazi-	(zmir Highway)

FAMILY	GENUS	ТАХА		
		Acer negundo L.		
Aceraceaea (Sapindaceae)	Acer	Acer platanoides L.		
Aizoaceae	Carpobrotus	Carpobrotus acinaciformis L.		
Anacardiaceae	Schinus	Schinus molle L.		
A	Nerium	Nerium oleander L.		
Apacynaceae	Nerium	Nerium oleander 'Nana'		
Araliaceae	Hedera	Hedera helix L.		
Arecaceae	Washingtonia	Washingtonia filifera Wendl.		
		Berberis thunbergii 'Atropurpurea'		
Berberidaceae	Berberis	Berberis thunbergii 'Atropurpurea Nana'		
F	Mahonia	Mahonia aquifolium Nutt.		
Betula		Betula verrucosa Roth.		
Betulaceae	Carpinus	Carpinus betulus 'Fastigiata'		
Bignoniaceae	Catalpa	Catalpa bignonioides Scop.		
Buddleiaceae	Buddleia	Buddleia davidii Franch.		
Constitution	44-11-	Abelia x grandiflora 'Confetti'		
Caprifoliaceae	Abelia	Abelia x grandiflora 'Prostata'		

FAMILY	GENUS	ТАХА				
	<i>T</i> · ·	Lonicera caprifolium L.				
	Lonicera	Lonicera nitida L.				
	Viburnum	Viburnum tinus L.				
		Euonymus alatus L.				
Celastraceae	Euonymus	Euonymus fortunei Turcz.				
		Euonymus japonica 'Aurea'				
Cornaceae	Cornus	Cornus alba L. Sedum acre L.				
Crassulaceae	Sedum	Sedum acre L.				
Crassulaceae	Seaum	Sedum sp.				
	Cupressocyparis	x Cupressocyparis leylandii M.L. Green.				
		Cupressus arizonica Greene.				
		Cupressus macrocarpa Hartw.				
	Cupressus	Cupressus macrocarpa 'Goldrest'				
Cupressaceae		Cupressus sempervirens L.				
	Juniperus	Juniperus horizontalis Moench.				
		Thuja orientalis L.				
	Thuja	Thuja orientalis 'Compacta'				
		Thuja orientalis 'Pyramidalis'				
Elaeagnaceae	Elaeagnus	Elaeagnus angustifolia L.				
Escalloniaceea	Escallonia	Escallonia sp.				
Fabaceae	Cytisus	Cytisus praecox 'Allgold'				
	Fagus	Fagus sylvatica L.				
_		Quercus cerris L.				
Fagaceae	Quercus	$\tilde{\sim}$ Quercus coccifera L.				
	~	Quercus robur L.				
Ginkgoaceae	Ginkgo	Ginkgo biloba L.				
Hamamelidaceae	Liquidambar	Liquidambar orientalis Mill.				
Hemerocallidaceae	Hemerocallis	Hemerocallis hybrida L.				
Hippocastanaceae	Aesculus	Aesculus hippocastanum L.				
Labiatae	Rosmarinus	Rosmarinus officinalis L.				
Lamiaceae	Lavandula	Lavandula angustifolia Mill.				
Lauraceae	Laurus	Laurus nobilis L.				
	Cercis	Cercis siliquastrum L.				
	Gleditsia	Gleditsia triacanthos L.				
		Robinia pseudoacacia L.				
Leguminosae	Robinia	Robinia hispida L.				
		Robinia pseudoacacia 'Umbraculifera'				
	Spartium	Spartium junceum L.				
Lythraceae	Lagerstroemia	Lagerstroemia indica L.				
Magnoliaceae	Magnolia	Magnolia grandiflora L.				
Malvaceae	Hibiscus	Magnolia grandiflora L. Hibiscus syriacus L.				
Meliaceae	Melia	Hibiscus syriacus L. Melia azedarach L.				
Mimosaceae	Acacia	Melia azedarach L. Acacia retinoides Schltr.				
Moraceae	Morus	Acacia retinoides Schltr. Morus alba L.				
Myrtaceae	Callistemon	Callistemon laevis L.				
mynuccuc	Forsythia	Forsythia x intermedia Zab.				
Oleaceae	Fraxinus	Fraxinus excelsior L.				
Judeede	Jasminum	Jasminum nudiflorum L.				

FAMILY	GENUS	TAXA				
	Ligustrum	Ligustrum japonicum Thunb.				
	01	Olea europaea L.				
	Olea —	Olea oleaster L.				
	Syringa	Syringa vulgaris L.				
Onagraceae	Gaura	Gaura lindheimeri Engelm. & A.Gray.				
		Chamaerops excelsa L. Chamaerops humulis L.				
Palmea	Chamaerops	*				
D .		Cedrus atlantica Manetti.				
Pinaceae	Cedrus	Cedrus deodora G.Don.				
		Cedrus libani A.Rich.				
	D:	Picea pungens L.				
	Picea	Picea pungens 'Glauca'				
Pinaceae		Pinus brutia Henry.				
	Pinus	Pinus nigra Arnold.				
		Pinus pinea L.				
Pittosporaceae	Pittosporum	Pittosporum tobira 'Nana'				
_		Platanus occidentalis L.				
Platanaceae	Platanus	<i>Platanus orientalis</i> L.				
	Miscanthus	Miscanthus sinensis L.				
Poaceae	Panicum	Panicum virgatum 'Heavy Metal'				
Punicaceae	Punica	Punica granatum L.				
	Cotoneaster	Cotoneaster horizontalis Decne.				
		Cotoneaster salicifolia L.				
	Malus	Malus floribunda Sieb. ex Van Houtte.				
		Photinia fraseri 'Nana'				
	Photinia	Photinia fraseri 'Red Robin'				
		Photinia serrulata Franch.&Sav.				
Rosaceae	Prunus	Prunus cerasifera Ehrh.				
		Pyracantha coccinea Roem.				
	Pyracantha	Pyracantha coccinea 'Nana'				
		Rosa canina L.				
	Rosa	Rosa x hybrida L.				
		Rosa 'meilland'				
	Spirea	Spirea vanhouttei Zab.				
	Populus	Populus tremula L.				
Salicaceae	Salix	Salix alba L.				
2	Salix					
Simaroubaceae	Ailanthus	Salix babylonica L. Ailanthus altissima Mill.				
Tamaricaceae	Tamarix					
Tiliaceae	Tilia	Tamarix tetrandra Pall. Tilia tomentosa Moench.				
Ulmaceae	Celtis	Celtis australis L.				
Vitaceae	Ampelopsis	<i>Celtis australis</i> L. <i>Ampelopsis quinquefolia</i> L.				

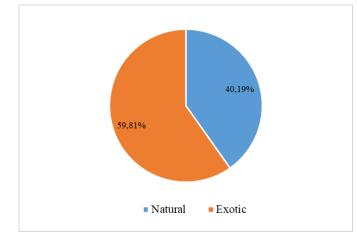
Considering the distribution of taxa according to their families, it has been seen that taxa mostly belong to Rosaceae (13 taxa) and Cupressaceae (9 taxa) (Figure 2).

Families	N-Samp.Num.	GD (%)	N-Samp. Num.	SD (%)	N-Samp.Num.	VD (%)
Aceraceaea	1	1.33	2	1.87	0	0.00
Aizoaceae	1	1.33	1	0.93	0	0.00
Anacardiaceae	1	1.33	1	0.93	0	0.00
Apacynaceae	1	1.33	2	1.87	1	5.88
Araliaceae	1	1.33	1	0.93	0	0.00
Arecaceae	1	1.33	1	0.93	0	0.00
Berberidaceae	2	2.67	3	2.80	2	11.76
Betulaceae	2	2.67	2	1.87	1	5.88
Bignoniaceae	1	1.33	1	0.93	0	0.00
Buddleiaceae	1	1.33	1	0.93	0	0.00
Caprifoliaceae	3	4.00	5	4.67	1	5.88
Celastraceae	1	1.33	3	2.80	1	5.88
Cornaceae	1	1.33	1	0.93	0	0.00
Crassulaceae	1	1.33	2	1.87	0	0.00
Cupressaceae	4	5.33	9	8.41	3	17.65
Elaeagnaceae	1	1.33	1	0.93	0	0.00
Escalloniaceea	1	1.33	1	0.93	0	0.00
Fabaceae	1	1.33	1	0.93	0	0.00
Fagaceae	2	2.67	4	3.74	0	0.00
Ginkgoaceae	1	1.33	1	0.93	0	0.00
Hamamelidaceae	1	1.33	1	0.93	0	0.00
Hemerocallidaceae	1	1.33	1	0.93	0	0.00
Hippocastanaceae	1	1.33	1	0.93	0	0.00
Labiatae	1	1,33.	1	0.93	0	0.00
Lamiaceae	1	1.33	1	0.93	0	0.00
Lauraceae	1	1.33	1	0.93	0	0.00
Leguminosae	4	5.33	6	5.61	2	11.76
Lythraceae	1	1.33	1	0.93	0	0.00
Magnoliaceae	1	1.33	1	0.93	0	0.00
Malvaceae	1	1.33	1	0.93	0	0.00
Meliaceae	1	1.33	1	0.93	0	0.00
Mimosaceae	1	1.33	1	0.93	0	0.00
Moraceae	1	1.33	1	0.93	0	0.00
Myrtaceae	1	1.33	1	0.93	0	0.00
Oleaceae	6	8.00	7	6.54	0	0.00
Onagraceae	1	1.33	1	0.93	0	0.00
Palmea	1	1.33	2	1.87	0	0.00
Pinaceae	3	4.00	8	7.48	1	5.88
Pittosporaceae	1	1.33	1	0.93	1	5.88
Platanaceae	1	1.33	2	1.87	0	0.00
Poaceae	2	2.67	2	1.87	1	5.88
Punicaceae	1	1.33	1	0.93	0	0.00
Rosaceae	7	9.33	13	12.15	3	17.65
Salicaceae	2	2.67	3	2.80	0	0.00
Simaroubaceae	1	1.33	1	0.93	0	0.00
Tamaricaceae	1	1.33	1	0.93	0	0.00
Tiliaceae	1	1.33	1	0.93	0	0.00
Ulmaceae	1	1.33	1	0.93	0	0.00
Unnaccac	1	1.33	1	0.93	0	0.00

Table 2. Distributions of the taxa, determined at the whole study area, according to families

N-Samp. Num.: N sampling number GD: Genus Distribution SD: Species Distribution VD: Sub-species and variety distribution

Bursa Uludağ Üniversitesi Ziraat Fakültesi Dergisi	Özkan & Zencirkıran
Journal of Agricultural Faculty of Bursa Uludag University	Haziran/2022, 36(1)



The result of the evaluations made in terms of origin showed that among the landscape plants which are used as taxa in the study field, 59.81% are exotic (foreign) taxa and 40.19% are natural (domestic) taxa (Figure 3).

Figure 3. Distribution of taxa determined throughout the study area according to natural and exotic species

Evaluations made in terms of life forms showed that, 49.54% of the landscape plants in the project area are trees, 39.25% of which are shrubs, 2.80% of which are climbers, 2.80% of which are palms, and 5.61% of which are herbaceous plants and groundcovers (Figure 4). It was determined that among the taxa determined, 15.89% of which are from the Gymnospermae sub-group and 84.11% of which are from the Angiospermae sub-group (Figure 5).

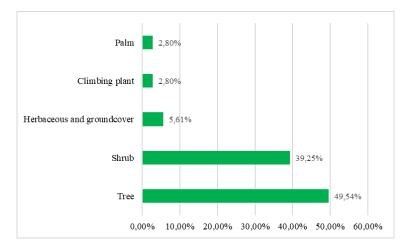


Figure 4. Distributions of the taxa according to life forms

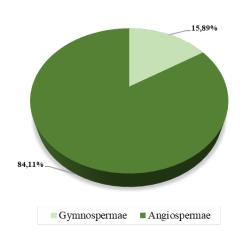


Figure 5. Distributions of the taxa according to taxonomic groups

It was identified that among the taxa determined, 27.10% of which have round-scattered form and 20.56% of which have scattered form (Figure 6), 23.37% of which have fine texture, 51.40% of which have medium texture, 25.23% of which have coarse texture (Figure 7), at the same time, 32.71% have smell effect, 65.42% of which have emphasis effect, and 30.84% of which have fall colour effect (Figure 8).

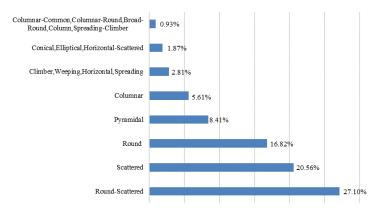


Figure 6. Distributions of taxa according to their forms

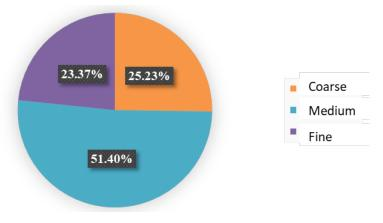


Figure 7. Distributions of taxa according to their textures

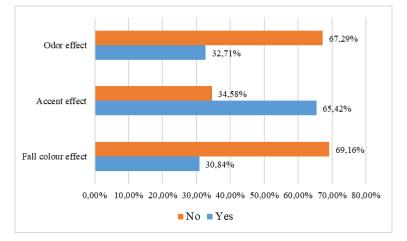


Figure 8. Distributions of taxa according to their odor-accent-fall colour effects

When the ecological tolerance status of the taxa in the whole study area is evaluated, it was determined that 85.05% of the taxa were resistant to air pollution, 76.64% of the taxa were resistant to wind, 35.52% of the taxa were resistant to frost, 74.77% of the taxa were resistant to temperature, 63.55% of the taxa were resistant to drought, and 37.38% of the taxa were resistant to salinity (Figure 9).

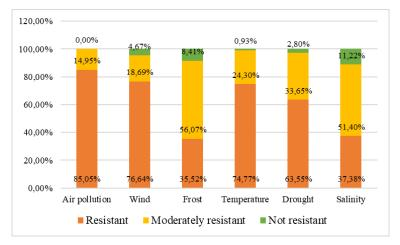


Figure 9. Distributions of taxa according to their ecological tolerance

In the evaluations made in terms of their light requirements, it was determined that 1.87% of the taxa required penumbra, 70.09% of which required penumbra/sun, and 28.04% of which required a sunny environment (Figure 10).

Evaluations made in terms of suitability for highway planting revealed that 92.52% of the taxa used were suitable and 7.48% of which were not suitable for this purpose (Figure 11).

Bursa Uludağ Üniversitesi Ziraat Fakültesi Dergisi	Özkan & Zencirkıran
Journal of Agricultural Faculty of Bursa Uludag University	Haziran/2022, 36(1)

As a result of the evaluations made in terms of their care requirements, it was determined that 57.01% of the taxa are in the group of the taxa that require low care, 40.19% fall in the group that require medium care, and 2.80% fall in the group that require high care (Figure 12).

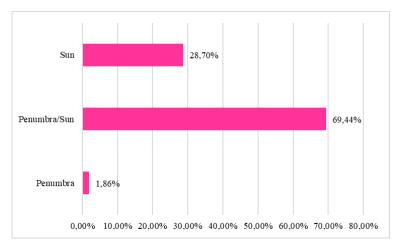


Figure 10. Distributions of the taxa according to their light requirements

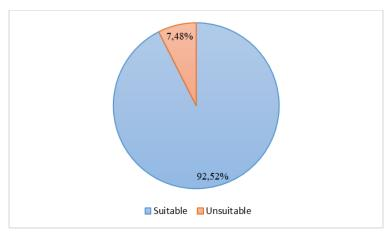


Figure 11. Distributions of the taxa according to their suitability status for highway landscape tree

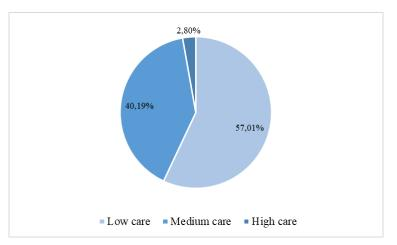


Figure 12. Distributions of the taxa according to their care requirements

Discussion and Conclusion

"Gebze-Orhangazi-İzmir Highway" is Turkey's longest highway with 426 km and was completed between 2015-2019. Within the scope of this study, the landscape plants which are used in the landscape design of the Gebze-Orhangazi-İzmir Highway were evaluated in detail.

It was seen that landscape plants belonging to 108 different taxa in total of 49 families and 75 genera area were used in the entire 426 km project field, and that 59.81% of the taxa used were exotic (foreign) and 40.19% natural (domestic) taxa. Although, the use of natural taxa is important for landscape applications compatible with ecology (Dilaver et al. 2020), it has been seen that they are used at low rate in the highway area.

In terms of landscape plants, it was determined that the highest diversity was between the Gebze-Orhangazi section (87 taxa) and the least diversity was between the Bursa-Susurluk section (32 taxa). At the same time, it was seen that the taxa of landscape plants that take place in the Angiospermae group were used at the highest rate in the Gebze-Orhangazi section with a rate of 82.76%, and the taxa of landscape plants in the Gymnospermae group were used at the highest rate in the Bursa-Susurluk section with a rate of 31.25%.

It was seen that the taxa in the form of trees were predominantly used throughout the highway route and the most intensively used ones were Cedrus libani A. Rich. and Pinus pinea L., however; it was determined that the taxa such as Pyracantha coccinea Roem., Nerium oleander L., and Tamarix tetrandra Pall out of the taxa in shrub form were the most intensively used ones.

As it is known, ecological tolerance that is described as "the equivalent of the reaction range to which plants can withstand under extreme environmental conditions" (Şahin 2018) has gained greater importance under the effects of climate change which we have started to experience more prominently in the recent years.

Stress factors such as drought, salinity, extreme hot and cold weather conditions, air pollution and strong wind caused by climate change cause the deterioration of the natural environment in which plants live, thereby resulting in productivity loss and stress formation in plants (Yener et al. 2020).

Therefore, the plant that is suitable for the green field systems is considered as a plant with high ecological tolerance, which is resistant not only to aesthetic criteria, but also to environmental and ecological factors (frost, salinity, drought, precipitation, etc.) of the implementation area. (Piccolo and Landi 2020).

Within this framework, as a result of the evaluation of the taxa used in the design of the study area within the scope of ecological tolerance, it was determined that 85.05% of the taxa were resistant to air pollution, 76.64% of the taxa were resistant to wind, 35.52% of the taxa were resistant to frost, 74.77% of the taxa were resistant to temperature, 63.55% of the taxa were resistant to drought, and 37.38% of the taxa were resistant to salinity. The findings demonstrate that some of the taxa may be affected by the effects of serious climate change that may occur in future periods and that the highest rate of exposure may be caused by drought and salt stress.

Within the framework of today's design approaches, it is determined in this study that 92.52% of the taxa used in the highway landscape were suitable for this purpose and only 7.48% were not suitable for this purpose

and seen that this situation will be inevitably affected by the effects of climate change to be experienced in the upcoming process.

On the other hand, wildlife transitions on highways have great importance for sustainability of natural life (Metin Öz 2019). Although the existence of the ecological bridge that is located in Balıkesir-Kırkağaç section, which will provide the transition of wildlife in the study area, is important, the existence of only one bridge is not considered enough for the natural habitats of wild animals because the road route generally passes through rural areas that are far from cities.

As a results of the study; it is great importance that the data obtained are taken into account for the highway landscapes that will be realized in the following years.

Acknowledgment

No ethics commission permission is required in this manuscript. The manuscript has been prepared in accordance with publication and research ethics. The authors declare that there is no conflict of interest regarding the publication of this article.

References

- Akdeniz, N.S., Ender, E., Zencirkıran, M. 2017. Evaluation of Ecological Tolerance and Requirements of Exotic Conifers in the Urban Landscape of Bursa. *Fresenius Environmental Bulletin.* 26 (10): 5688-5692.
- Akdeniz, N.S., Tümsavaş, Z., Zencirkıran, M. 2019. A Research on the Soil Characteristics and Woody Plant Species of Urban Boulevards in Bursa, Turkey. *Journal of Agricultural Science and Technology*. 21(1): 129-141
- Anonymous, 2019a. The Plant List. http://www.theplantlist.org/ (Date of Access: 24.06.2019).
- Anonymous, 2019b. Türkiye Bitkileri (Plants of Turkey). https://www.turkiyebitkileri.com/tr. (Date of Access: 27.06.2019).
- Anonymous, 2019c. BITKIVT Online Plant Database. https://www.bitkivt.itu.edu.tr/en/ (Date of Access: 05.08.2020).
- Anonymous, 2019d. Plants. NC State University Extension. https://plants.ces.ncsu.edu/ (Date of Access): 27.06.2019).
- Anonymous, 2020. Map of Highways in Turkey. www.kgm.gov.tr (Date of Access): 05.12.2020).
- Balkaya, T. 2016. Landscape Project and Report of Gebze-Orhangazi-İzmir Highway's Susurluk-İzmir Section. Ankara 51 pp.

- Dere, E.E., 2017. Landscape Visual Analysis and Evaluation: A Case Study of TEM Highway. Master's Thesis. Namık Kemal University, Graduate School of Natural and Applied Sciences, Department of Landscape Architecture, Tekirdağ. 162 pp.
- Dilaver, Z., Öztekin, M., Yılmaz, M. 2020. Assessment of Ornamental Characteristics of Some Natural Taxons in Soguksu National Park. *Journal of Agricultural Faculty of Bursa Uludag University*, 34 (Special Issue):197-215.
- Dirik, H., 2005. Rural Landscape: Principles of Planning and Application. Publications of İstanbul University Faculty of Forestry, İstanbul, ISBN: 975-404-749-9. 453 pp.
- Ermeydan, M., Peker, M., Cebeci, M., Bahadır, B., Balık, S. 2016. İstanbul Ağaç ve Peyzaj A.Ş. Plant Catalogue. Bilnet Printing House, İstanbul. 664 pp.
- Ertekin, M. 2010. Landscape Planning and Plantation Studies of Highway. Ecological Life Sciences, 5, (2), 105-125, e-Journal of New World Sciences Academy.
- Güngör, İ., Atatoprak, A., Özer, F., Akdağ, N., Kandemir, N. 2002. World of Plants: Sapling Growing Principles with Details of Plant Introduction. Lazer Ofset Printing House, Ankara. 384 pp.
- Hillier, J. 1998. The Hillier Manual of Trees and Shrubs. Pocket edition. A David and Charles Book.
- Karakaş, P. 1998. Environmental Impact Assessment Studies and Environmental Impacts of The Highways from the Point of Landscape Architecture on the Example İzmir - Urla - Çeşme Motorway. Master's Thesis, Ege University, Graduate School of Natural and Applied Sciences, Department of Landscape Architecture, İzmir. 195 pp.
- Koç, N., 1979. Communique of the Seminar on Functional and Aesthetic Benefits and Technical Methods of Highway Afforestation, Landscape Planning Principles of Highways: 'Application Examples from Our Country and Foreign Countries'. Special Issue of Landscape Architecture Magazine and Highways Bulletin, p:13-18
- Koç, N. ve Şahin, Ş., 1999. Rural Landscape Planning. Ankara University, Faculty of Agriculture, Publication Number: 1509 (463), Ankara. 184 pp.
- Köseoğlu, M., 1980. Research on Landscape Planning of Socio-Economically Important Highways in the Aegean Region. Ege University, Faculty of Agriculture, Publication No:378. İzmir.
- Metin Öz, T.B., 2019. Evaluation of the planning and design principles of wild life transitions on some departments of North Marmara Motorway. Master's Thesis, Düzce University, Graduate School of Natural and Applied Sciences, Department of Landscape Architecture, Düzce. 317pp.
- Otuzoğlu, Y., Otuzoğlu, N., Karahan, A., Hacıosmanoğlu, A. 2014. Landscape Projects and Landscape Application Project Report of Gebze-Orhangazi-İzmir Highway's Gebze-Susurluk Section. Ankara, 87 pp.
- Pamay, B. 1992. Plant Material I: Trees and Treelets. Uycan Printing House, İstanbul. 80 pp.
- Pamay, B. 1993. Plant Material II A: Flowering Shrubs, B: Ivies, C: Cactuses, D: Reeds. Orhan Ofset, İstanbul.128 pp.

- Piccolo EL, Landi M. 2020. Red-leafed species for urban "greening" in the age of global climate change. Journal of Forestry Research. 32, 151-159.
- Selim, C., Atabey, S. 2020. Determination of The Benefits of Urban Road Plantings: A Case Study of Atatürk Boulvard (Antalya). *Journal of Agricultural Faculty of Bursa Uludag University*, 34(Special Issue):235-247.
- Selimoğlu, B. 1994. A Research on Landscape Design Concepts for the Highways of Turkey. Ph. D. Thesis. Ankara University, Graduate School of Natural and Applied Sciences, Department of Landscape Architecture. Ankara. 196 pp.
- Şahin, S. 2018. Ecological Concepts. Landscape ecology lecture notes; [accessed: 2020 November 10]. https://acikders.ankara.edu.tr/course/index.php?categoryid=31
- Türkdoğdu, H. 2016. Research on current planting of Istanbul O-1, O-2 highways, and some connection roads. Master's Thesis. Istanbul Technical University, Graduate School of Natural and Applied Sciences, Department of Landscape Architecture, İstanbul. 152 p.
- Yener, D., Seyidoğlu Akdeniz, N., Zencirkıran, M. 2020. Ecological Tolerance and landscape Woody Plants. In Zencirkıran M, editor. Trends in landscape, agriculture forestry and natural Science. Newcastle: Cambridge Scholars Publishing; p.1-21.
- Zencirkıran, M. 2013. Peyzaj Bitkileri I. (Açık tohumlu bitkiler Gymnospermae) (Landscape Plants I. (Naked Seed Plants Gymnospermae)) Nobel Publishing House. 475 pp.
- Zencirkıran, M., Akdeniz, N.S. 2017. Evaluation of Woody Plant Taxons in the Bursa Urban Parks in Terms of Ecological Tolerance Criteria. *Journal of Bartin Faculty of Forestry*, 19 (2): 11-19.